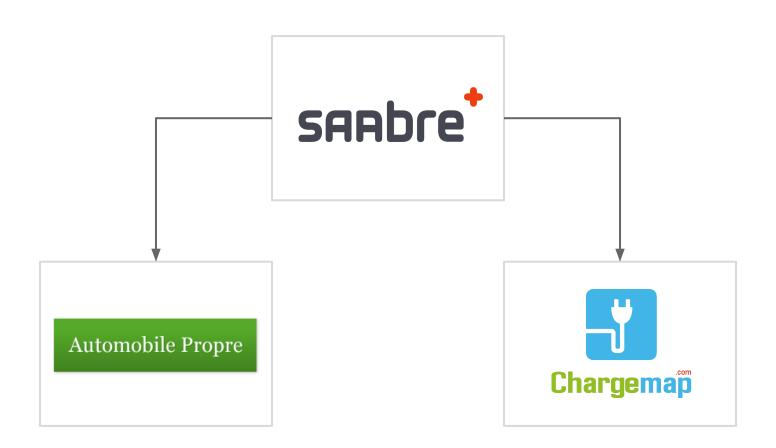


Creating a reliable map of charging stations with EV drivers

by Yoann NUSSBAUMER



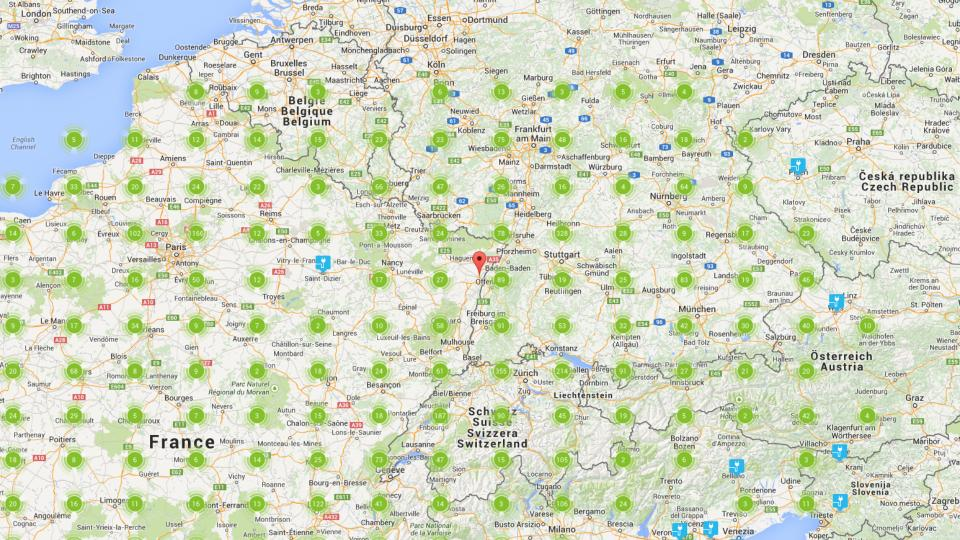


Why ChargeMap?





What are the challenges with charging station information?










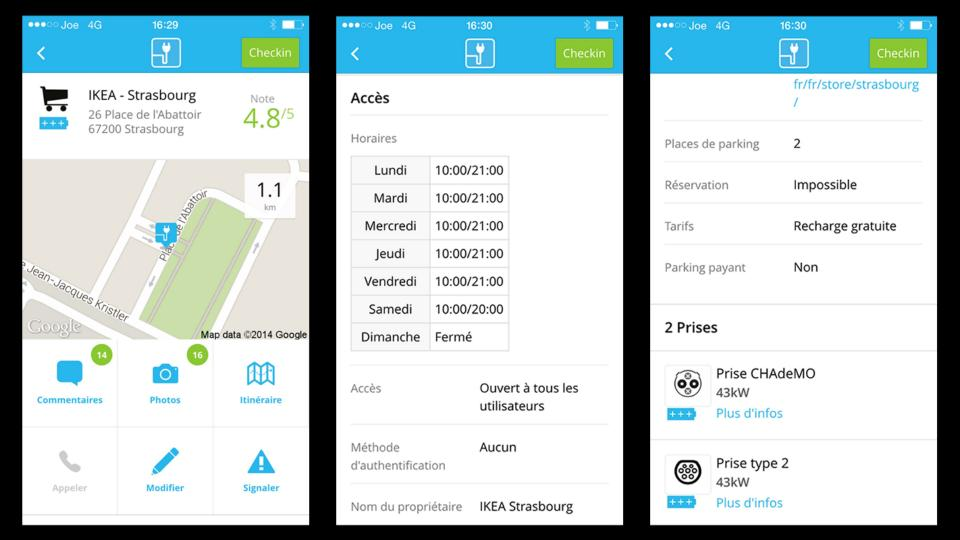

















Why is working with users essential?



How does ChargeMap work with its community of users?

1 - Providing the "basic" information

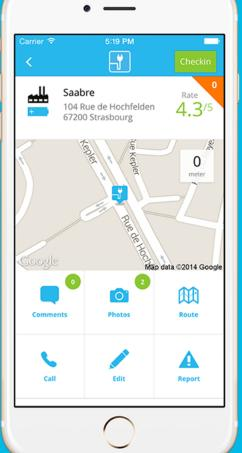
- Working with operators
- Watching the press for new charging stations
- Working (hard) in the background to clean up/verify data



2 - Providing the right tools







3 - Reviewing user contributions



Is the picture credible?
Is the user a regular contributor?
What else can we add?

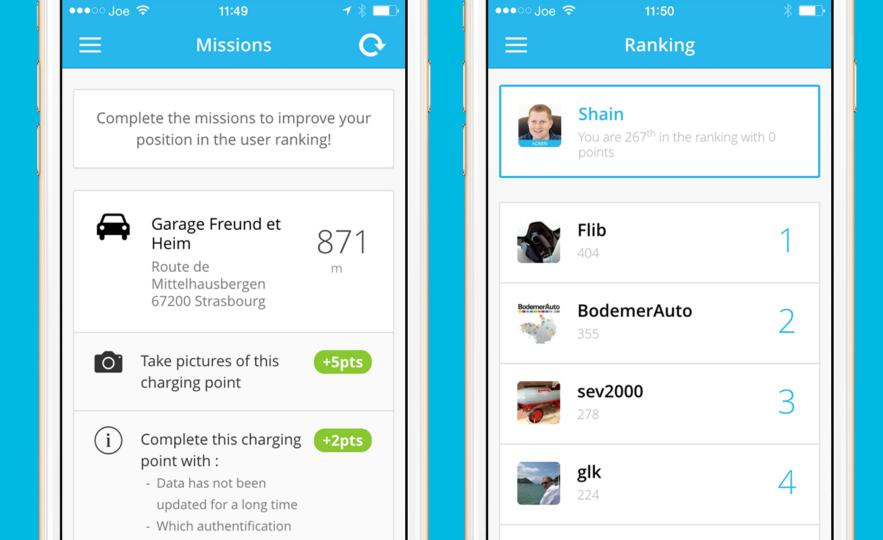
- plug type?
- the operator name?
- information about access?
- can we improve the location?
- ...

Validate the picture
Update the charging station with
the additional information

...

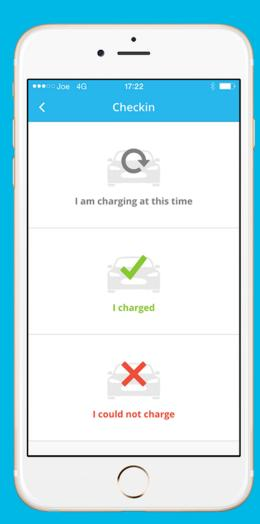


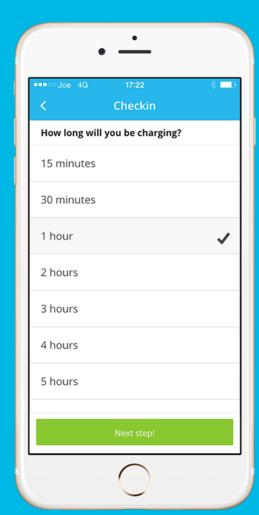
4 - Assigning missions



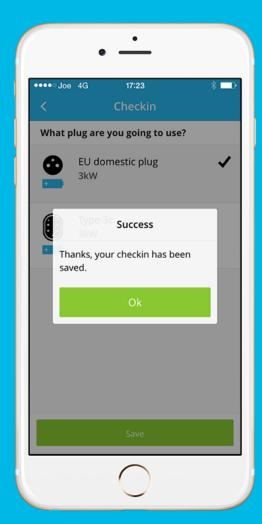
5 - Focusing on real-time information

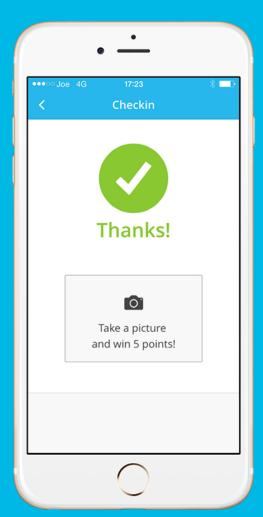














The results

- The most reliable database in France
- Major progression in Europe
- A "Trip saver " for some users!



ALL COUNTRIES

Last update : 22/10/2014

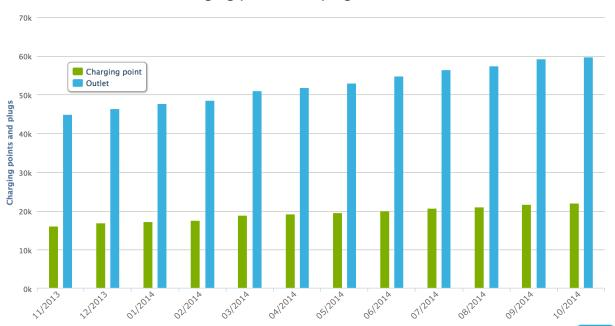
21 908
charging points

59 726
plugs

13 629
Members

17 188
photos

Number of charging points and plugs in the last 12 months






Conclusion

- You can contribute too!
- We're looking for data from operators





Yoann NUSSBAUMER | y@saabre.com